Ticketing information

Ticket type	Where to buy tickets								
, mari	Selected go card agents and on the TransLink website	TransLink bus operators ^	Queensland Rail selected stations	TransLink fare machines					
TransLink go card A smart card that	~	*	~	~					
stores value for									
travel on TransLink									
services.									
TransLink single #		~	~	~					
One-way ticket to reach your destination									
(not return). Final									
transfers must be									
made within two hours									
of ticket issue.									

Proof of concession entitlement must be presented upon request or full fare will be charged. Please visit **translink.com.au** for more information including where to buy a *go* card, or call TransLink on **13 12 30**.

- Top up an existing go card at all fare machines with adult go cards also available for purchase from selected fare machines at busway stations and bus interchanges.
- # Further conditions apply for single tickets. Passengers travelling through 4 zones or more will have their final transfer time extended a further 90 minutes in addition to the two hours.

Track your bus in real-time with our MyTransLink app.

Timetable information

How to read this timetable

- 1. Use the route map to find the two timing points your stop is located between.
- 2. Find these points on the timetable. Your bus is scheduled to arrive between the times shown for these points. For example, if your bus stop is between timing points ② and ③ on the map, then the bus is scheduled to arrive between the times listed for ③ and ③.

Please note the times shown are approximate. We advise customers to be at their bus stop at least five minutes before the scheduled departure time.

Travel tips

- Pre-plan your trip at MyTransLink app, translink.com.au or call 13 12 30.
- Top up your go card or have the correct fare ready before boarding.
 If you have a concession card, have it ready to show the driver.
- 3. Read the number on the approaching bus to check if it is the one you want.
- Raise your hand so the driver knows to stop.
- 5. On the bus find your seat quickly. If you need to stand, hold onto a handle.
- Ring the bell to let the driver know to stop at the next stop for you to get off.
 Stay seated until the bus stops and touch off with your go card as you get off.
- Wait for the bus to move away and check the road is clear before crossing the road.

Your Gold Coast Region bus operator



TLSSBLTT023

Due to unforeseen circumstances, details on this timetable may change.



Download the MyTransLink app for the most relevant bus, train, ferry and tram information in the palm of your hand.





746, 749

746 Yarrimbah Dr to Nerang station

749 Dugandan St to Nerang station

Effective from 9 August 2021

Route descriptions

746 Yarrimbah Dr to
Nerang station
servicing Nerang West,
Nerang and Nerang station.
Operates Monday
to Friday.

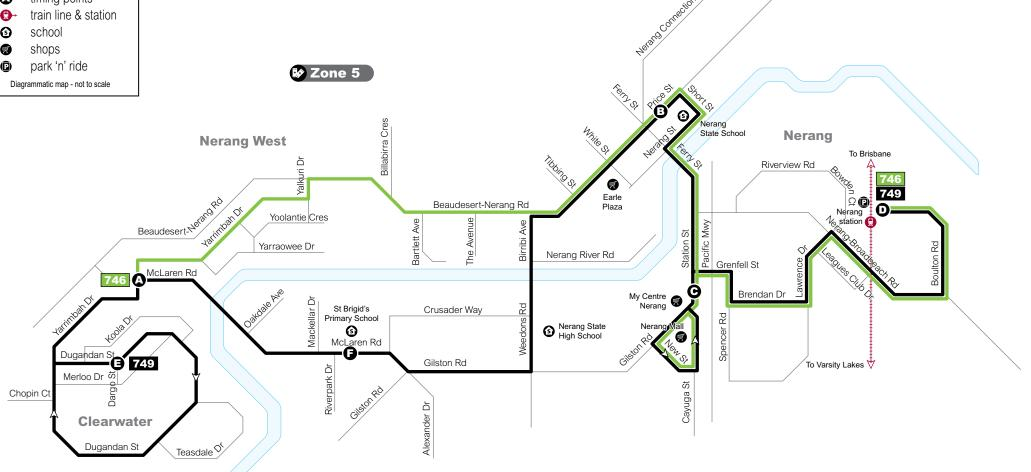
749 Dugandan St to
Nerang station
servicing Clearwater,
Nerang and Nerang station.
Operates Monday
to Friday.











Route 746

Servicing

Nerang West Nerang Nerang station

Route 749

Servicing Clearwater Nerang Nerang station



Yarrimbah Drive to Nerang station

servicing Nerang West, Nerang and Nerang station

Monday to Friday										
map ref Route number	746	746	746	746	746	746	746	746	746	746
	am	am	am	am	am	am	pm	pm	pm	pm
A Nerang West, Yarrimbah Dr	6.53	7.53	8.53	9.53	10.53	11.53	12.53	1.50	2.50	4.50
Nerang State School	6.57	7.57	8.57	9.57	10.57	11.57	12.57	1.56	2.56	4.56
My Centre, Nerang	7.04	8.04	9.04	10.04	11.04	12.04	1.04	2.04	3.04	5.04
Nerang Station	7.09	8.09	9.09	10.09	11.09	12.09	1.09	2.10	3.10	5.10



Route **749**

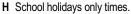
Dugandan Street to Nerang station

servicing Clearwater, Nerang and Nerang station

Monday to Friday											
map Route number	749	749	749	749	749	749	749	749	749	749	749
	am	am	am	am	am	pm	pm	pm	pm	pm	pm
Nerang, Dugandan St	7.14	8.14	9.14	10.14	11.14	12.14	1.14	2.14	S3.19	H3.14	4.17
G St Brigids Primary School - Nerang	7.19	8.19	9.17	10.17	11.17	12.17	1.17	2.17	S3.25	H3.20	4.23
Nerang State School	7.27	8.27	9.24	10.24	11.24	12.24	1.24	2.24	S3.32	H3.27	4.29
My Centre, Nerang	7.35	8.35	9.32	10.32	11.32	12.32	1.32	2.32	S3.41	H3.36	4.37
Nerang Station	7.40	8.42	9.37	10.37	11.37	12.37	1.37	2.37	S3.47	H3.42	4.43

Explanations

Public holidays – please visit **translink.com.au** or call **13 12 30** for confirmation of public holiday timetables.



S School day only times.



Train connections

Transfer to or from the Gold Coast line at Nerang station.

For real-time connecting train services, please download the MyTransLink app, visit translink.com.au or call 13 12 30.



Nerang station to Yarrimbah Drive

servicing Nerang station, Nerang and Nerang West

Monday to Friday								
map Route number	746	746	746	746	746	746	746	746
Nerang station, stop D My Centre, Nerang		9.19		11.19	pm 12.19 12.26			
Nerang State School Nerang West, Yarrimbah Dr	8.30	9.30	10.30	11.30	12.30 12.36	1.30	2.30	4.30




Nerang station to Dugandan Street servicing Nerang station, Nerang and Clearwater

Monday to Friday										
ref Route number	749	749	749	749	749	749	749	749	749	749
	am	am	am	am	am	pm	pm	pm	pm	pm
Nerang station, stop F	7.52	8.52	9.52	10.52	11.52	12.52	1.52	S2.49	H2.49	3.52
My Centre, Nerang	7.56	8.56	9.56	10.56	11.56	12.56	1.56	S2.55	H2.55	3.59
Nerang State School	8.01	9.01	10.01	11.01	12.01	1.01	2.01	S3.00	H3.00	4.04
G St Brigids Primary School - Nerang	8.09	9.09	10.09	11.09	12.09	1.09	2.09	S3.14	H3.09	4.12
Nerang, Dugandan St	8.13	9.13	10.13	11.13	12.13	1.13	2.13	S3.18	H3.13	4.16

Explanations

Public holidays – please visit translink.com.au or call 13 12 30 for confirmation of public holiday timetables.



S School day only times.



Train connections

Transfer to or from the Gold Coast line at Nerang station. For real-time connecting train services, please download the MyTransLink app, visit translink.com.au or call 13 12 30.